

Developing World requires reliable geospatial information

- Expected by society
- Needed after Disasters
- Inspired by rapidly evolving technologies
- Driven by global goals

Are your colleagues ready and equipped to deal with these challenges?

Are students educated to address these issues?

Hong Kong - Typhoon Mangkhut



Officials and utility companies appeal for public understanding as they race against time to repair train tracks, ferry piers and power lines while removing 1,500 toppled trees blocking critical transport arteries

Source: South China Morning Post

kadaster

3|

Lombok, Indonesia – earthquake



About 350,000 have been displaced as a result of the tremors.

Source: Aljazeera

kadaster

Syria – (Post) Conflict



Article 10

The Syrian law empowers local administrations to re-register property ownership within their areas, a move that requires landowners to be present.

"For millions of internally displaced and refugees, such proof [of ownership] will most likely be mission impossible," said Maha Yahya, director of the Carnegie Middle East Centre in Beirut. "Many left without title deeds, some lived in informal settlements, therefore without legally recognised proof of ownership and for others - mainly refugees - going back to Syria to provide such proof is tantamount to a suicide mission. Source: The Guardian

Sweden - Forest Fire




Maps of areas affected by forest fires are difficult to keep updated, as the situation can change rapidly.

Source: Krisinformation

kadaster

Thailand – Cave rescue



Source: Dominica News Online



Early maps shared by others on social media were found to lack the accuracy needed for a real operation.

The first task of the GIS and mapping team was to gather topographic maps, high-resolution Digital Elevation Model data from SRTM and other sources, and essential GIS Layers including the 2D shape of the cave.

Geological and mapping experts considered the absolute and relative accuracy of all topographic data together.

Source: GIMInternational





Need for Tenure Security

Formal land tenure in the world

| | Total | SSA | ECA | LAC | MNA | OECD | SAS | EAP |
|-------------------------------------|-------|------|------|------|------|------|------|------|
| Private plots in city registered | 0.22 | 0.04 | 0.32 | 0.03 | 0.14 | 0.68 | 0.25 | 0.24 |
| Private plots in city mapped | 0.46 | 0.13 | 0.60 | 0.31 | 0.48 | 0.97 | 0.25 | 0.52 |
| Private plots in country registered | 0.22 | 0.04 | 0.32 | 0.03 | 0.14 | 0.68 | 0.13 | 0.24 |
| Private plots in country mapped | 0.24 | 0.02 | 0.40 | 0.03 | 0.14 | 0.71 | 0.13 | 0.28 |
| No. of countries | 189 | 47 | 25 | 32 | 21 | 31 | 8 | 25 |

Source: K. Deininger – World Bank (2017)

SSA – Sub-Sahara Africa

ECA – Europe and Central Asia

LAC - Latin America and the Caribbean

MNA – Middle East and North-Africa

SAS – South Asia EAP – East Asia and the Pacific

kadaster



FIG Definition of the Functions of the Surveyor - 2004

Summary

A surveyor is a professional person with the academic qualifications and technical expertise to conduct one, or more, of the following activities;

- to determine, measure and represent land, three-dimensional objects, point-fields and trajectories;
- to assemble and interpret land and geographically related information,
- to use that information for the planning and efficient administration of the land, the sea and any structures thereon; and,
- to conduct research into the above practices and to develop them.

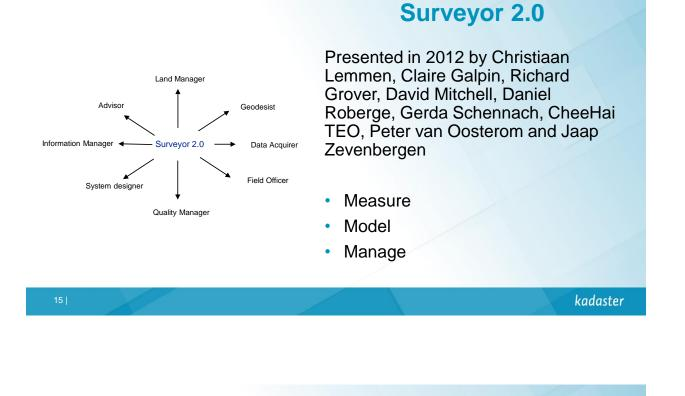
13 | http://www.fig.net/about/general/definition/index.asp

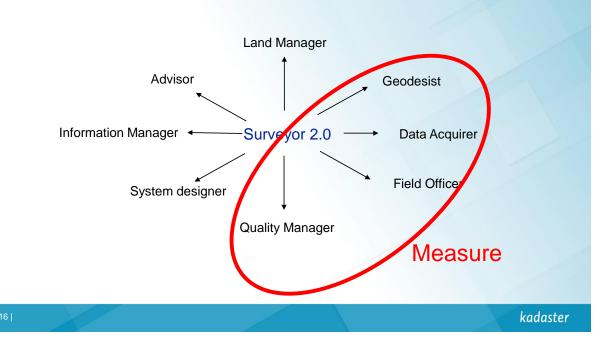
Call for Change

No development will take place without having a spatial dimension

No sustainable development will happen without the footprint of the surveyor

Stig Enemark, Honorary President of FIG





8

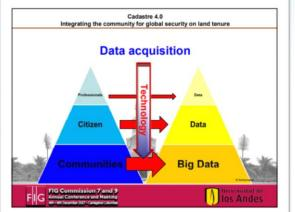




Cadastre 4.0

Cadastre 4.0 is a system based on fully automatically processing within a network surrounding of people and devices embedded in technological intelligence

> Initiated and presented by Gerda Schennach, chair FIG commission 7, 2015 – 2019



Cadastre 4.0

- Cadastre for society gets created by society
- Stakeholders become decisionmakers
- Citizen become shareholders

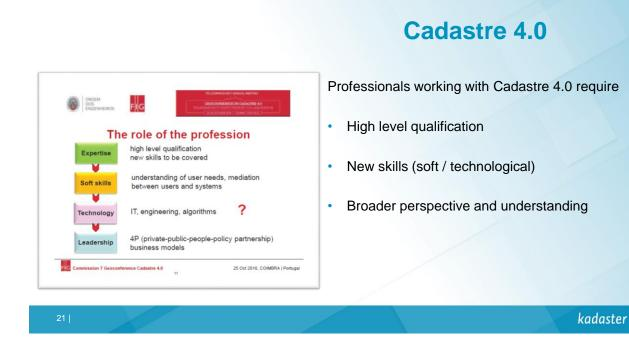
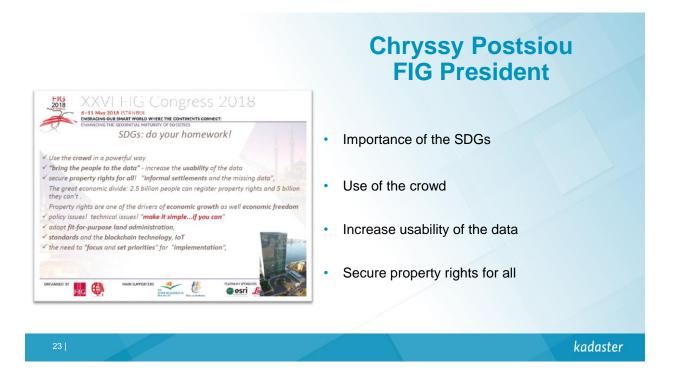


FIG President, Chryssy Potsiou FIG Congress, Istanbul, May 2018

It is the mandate of FIG to create "global" surveyors capable to contribute to the sustainable development agenda.

Surveyors who will have a "global education" that covers all fields of surveying but also who will have an understanding of the "global challenges" and who will be capable to develop the profession and work efficiently everywhere in order to improve every part of our world, so that nobody will be left behind.

Surveyors all over the world are committed and encouraged to test and take advantage of the current and emerging technological developments in order to improve their service to Society.



Robin McLaren in GIM International - 2017

"To be relevant, we must educate our students and continue to develop the capacity of our professionals to be as creative in business as they are in capturing, managing and analysing geospatial information.

The current limited scope of surveyors is largely a result of being taught 'what to think' rather than 'how to think' about the geospatial business.

To survive, surveyors will need to **embrace profound change**, move up the food chain by adding considerable value and be proactive in creating new, innovative markets. **Otherwise we will become irrelevant and extinct**."


Call for action to assess our role and to enable the change

kadaster

Colombia - Post Conflict



26 https://www.youtube.com/watch?v=pM9WBVzXSEI&feature=youtu.be



Nepal – Post disaster

| R A BETTER URBAN FUTURE | en al farra hera | | CLIENT LAND TOOL NETWORK | | | |
|--|-----------------------|----------|--------------------------|--|--|--|
| DOLKHA HOUSEHOLD ¹ ENUMERATION QUESTIONNAIRE | | | | | | |
| दोल | खा घरधुरी गणना प्रस्न | ावली | | | | |
| | Rev.17.07.2017 | | | | | |
| A. ENUMERATION गणना | | | | | | |
| 1. Questionnaire number+ ² प्रस्नावली न | म्बर | | | | | |
| Name of enumerator* (Last name, other names) নেত্র্যাক রাকরককা (থব, নাম) | | | | | | |
| English date of enumeration (dd/mm तथ्यांक संकलन अंग्रेजी मिति (गते/ महिन | | | | | | |
| 4. GPS ID number जि. पि. एस. आइडी नम्बर | | | | | | |
| 5. Camera ID number क्यामरा आइडी नम्बर | | | | | | |
| | | | | | | |
| B. RESPONDENT उत्तरदाता | | | | | | |
| 6. Name (Last Name, other names+) थर, | नाम | | | | | |
| 7. Mobile number मोबाईल नम्बर | | | | | | |
| 8. Gender <u>• लिंग</u> | 🗆 Female महि | त्ता (1) | | | | |
| | 🗆 Male पुरुष (| 2) | | | | |
| | 🗆 Other अन्य | (3) | | | | |



!Draft! Different Roles in FFP

| | Grassroot Surveyors | Land Professional | | |
|----------------------------|---|--|--|--|
| Approach | Review the approach in regards to local circumstances | Define approach | | |
| Tools and Manuals | Review manuals on usability Use manuals for conducting sensitisation and training | Draft and create manuals Use existing manual for training purposes for the grassroot surveying Conduct tools customisation | | |
| A/D Conversion | Perform A/D conversion after required training | Check quality after A/D conversion | | |
| Data Analysis | Analyse data by using predefined basic queries Support the interpretation of analysis results (both basic and complex) | Conduct advanced/complex data analysis | | |
| Presentation of Results | Present and sharing results to local communities | Support grassroot surveyors bringing institutional knowledge and guidance | | |
| Maintenance | • Purpose dependent | • Purpose dependent | | |
| 29 | | | | |

Role of the (grassroot) surveyor

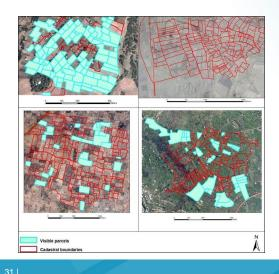
Table describes different roles of the surveyors and grass root surveyor while applying Fit-For-Purpose Land Administration. Based on experiences in Nepal, Indonesia, Mozambique and Colombia.

Drafted by Eva Unger and Christiaan Lemmen, 2018.

kadaster

!Draft! Different Roles in FFP Land Professional **Grassroot Surveyors** • Receive training and building confidence and Conduct training on methodology; identification; image preparation, interpret Training routine through exercising · Able to conduct training after successful and explanation completion of training from the professional surveyor Create spatial & cadastral intelligence within the grassroot surveyors • Organize when and where to conduct Organize local and / or national support from Planning & communication and data acquisition with the governmental agencies (decentralize and Preparation central approach) communities • Show support in the field through governmental · Build Trust relation with local community Awareness representative Train grassroot surveyors on how to conduct an inclusive and gender responsive validation in the field Conduct validation in the field with the communities Validation Supervise data organization, data management, tool/hardware management, logistical arrangements Conduct field work (data collection by drawing Data Acquisition on image or using GPS or other data acquisition method), collecting evidence on existing rights through photos of documents, photo of ID and person, • Introduce (communicate purpose and procedure) to household Check data on consistency Keep the overview Check data in detail after acquisition

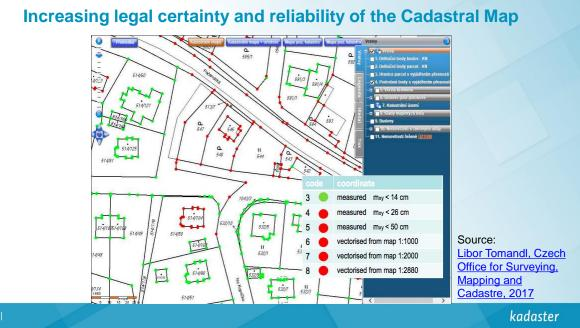
Automated Feature Extraction

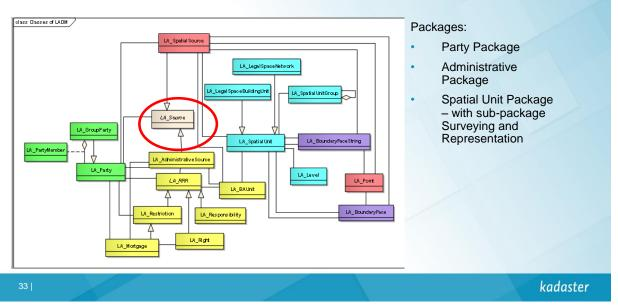


Visual interpretation of complete cadastral parcels in Ethiopia, Nepal, Rwanda and Ghana (clockwise from top-left).

An approach like this will greatly enhance the application of FFP approach in Land Administration for cadastral mapping in areas where no reliable data exists, for e.g. even if a small amount of boundaries could be automatically generated (e.g. 30 percent), potentially large cost reductions in cadastral surveying and mapping could be achieved

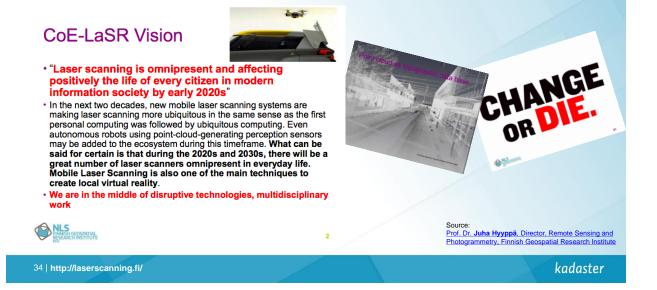
Source; Divyani Kohli, et al, 2017



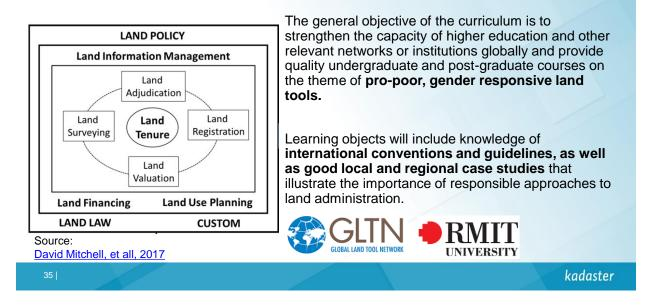


Blockchain and Ledger Technologies & LADM

Influence and potential of Lidar



Curriculum on Responsible Land Administration



If we want to

- Contribute to the SDGs & Urban Agenda
- Achieve land rights for all
- Apply Fit-For-Purpose Land Administration
- Add value to society
- Establish Cadastre 4.0
- Involve society
- Use LADM
- Work with efficient and smart tools
- Develop our profession

.....than

We need smart and creative surveyors who can adapt to the developing world and can contribute to a sustainable environment

"The Developing Role of the Surveyor in a Developing World"

We all have a responsibility to ensure that our colleagues are ready and equipped to deal with these challenges

and that students are educated to address these issues



