The Reasonable Land Parcel Identification of Local Government in Thailand

Vuttinan UTESNAN

SURVEYING DIVISION

The Reasonable Land Parcel Identification of Local Government in Thailand

Vuttinan UTESNAN

RAJAMANGALA UNIVERSITY OF TECHNOLOGY KRUNGTHEP

THAILAND

Topic

- WORKING STATEMENT
- PROPERTY TAXATION CONCEPTS
- LAND PARCEL IDENTIFICATION
- TAX MAP IN SUB-DISTRICT ADMINISTRATION
- PARCEL NUMBERING SYSTEM ANALYSIS
- LAND PARCEL IDENTIFICATION NUMBER
- THE EVALUATION
- CONCLUSION

WORKING STATEMENT

- Sub-district Administrative Organization(SAO) have collected property tax by using cadastral map to locate tax lots and assets.
- Tax maps are created in digital information that would be tied to a spatial data and non-spatial data for displaying.
- The land parcel identification is invented to relate to land record both spatial and non-spatial on this paper.

PROPERTY TAXATION CONCEPTS

- The tasks are discovery land value and listing assets of the taxable property by;
 - The assessment process
 - Tax map characteristic
 - Uses of tax maps

The assessment process

- interested in the parcels of realty situated within the jurisdiction
- the entities together on tax maps, parcel identification system, and property information records in the work of assessors
- assessors must know its influence, if any, on the taxable component

Tax map characteristic

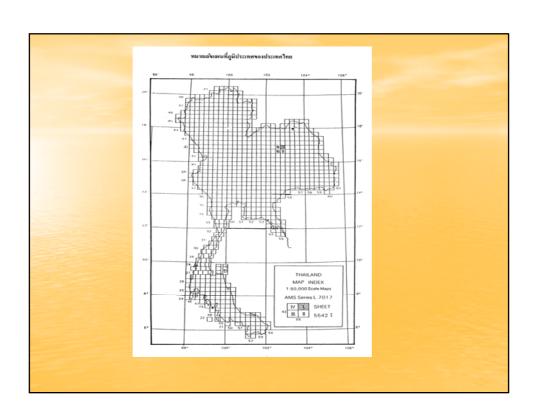
- show boundary lines, dimensions, and a unique identifier for each parcel for their basic purpose is to make possible the discovery, listing and valuation of taxable realty.
- interrelated via parcel identification
- associated plan and also an index card file

Uses of tax maps

- to discover property naturally leads to their use in valuation activity.
- together with associated records in the system
- linkage between tax maps and land use occurs via parcel identification

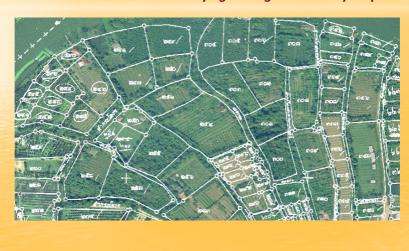
LAND PARCEL IDENTIFICATION

- On the cadastral system in Thailand under Department of Land regulation
- For example; Sheet Name: Nakornrachasrima Province, 1/4000 scale No. 5538IV-4234 Parcel Number



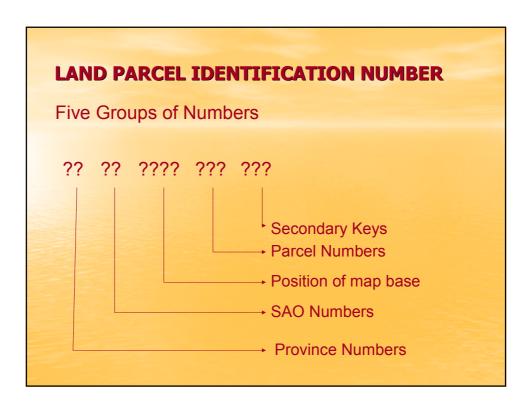
TAX MAP IN SUB-DISTRICT ADMINISTRATION

Ortho Photos are used for overlaying the digital boundary map



PARCEL NUMBERING SYSTEM ANALYSIS

- government survey, map-base and geographic coordinate code.
- DOL parcel identification is government survey, both of number and alphabet, national administration, precise by field survey, base on map projection. And only primary key.
- SAO parcel identification is base on base map as secondary data, specific area and purpose, should be in primary key and secondary key for cross reference to other record.



THE EVALUATION

- The land parcel identification must be provided to link not only to integrating land parcel information but also to across jurisdictional area and business process.
- The new data producers can be appended to the parcel identifier without disturbing current data producer's specification and across the other data set as a separate attribute.
- historical information tracking and reuse or retirement of parcel identification by pointing to records in source file and databases.
- could be nationally uniqueness number .

CONCLUSION

- The reasonable LPI has suggested to improve individual SAO recording system, with the incorporation of computer database systems in the future to share data national widely.
- Tax maps trends to interrelate in cadastral systems without conflict due to the same representing with difference code.

THANK YOU