STATE GEODETIC ADMINISTRATION Gruska 20 / HR-10 000 Zagreb www.dgu.hr

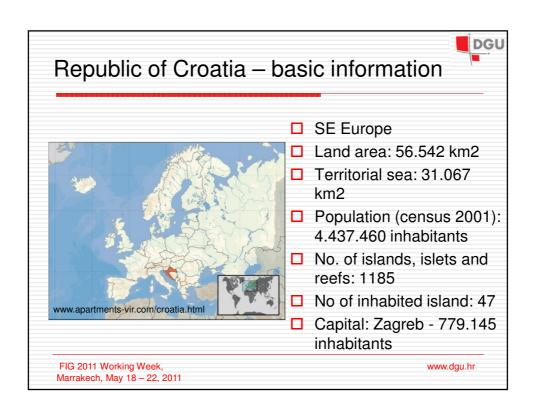


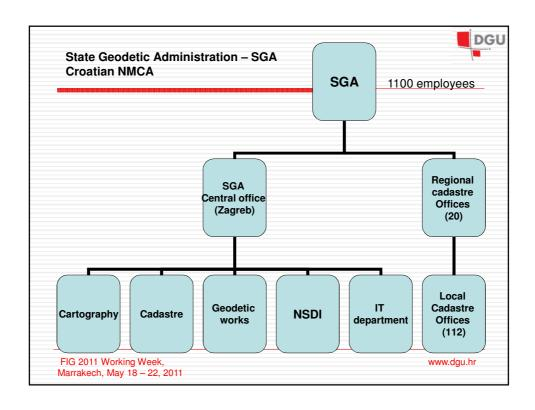
Development of the Croatian and regional SDI as a part of European SDI


Zeljko Bacic, Ljerka Rasic, Sanja Zekusic Croatia

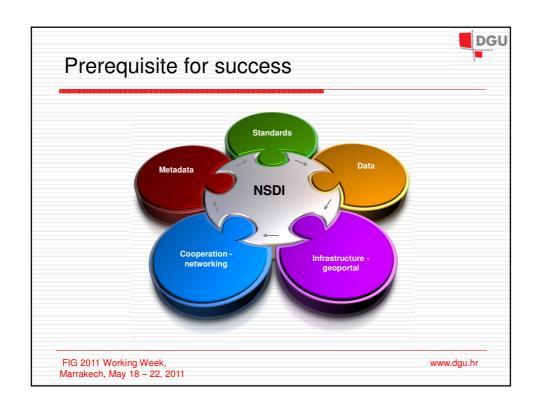
Presenter: Sanja Zekusic

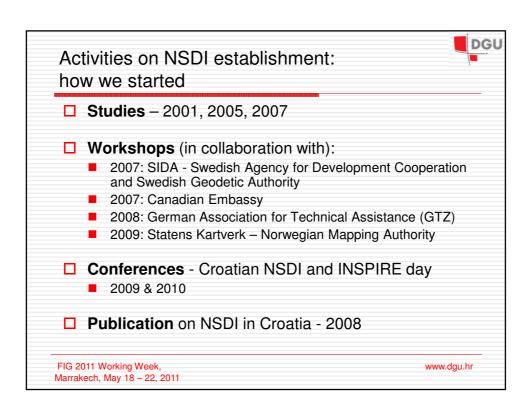
FIG 2011 Working Week, Marrakech, May 18 - 22, 2011









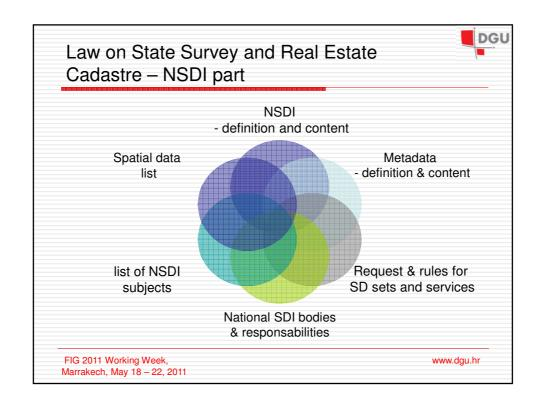


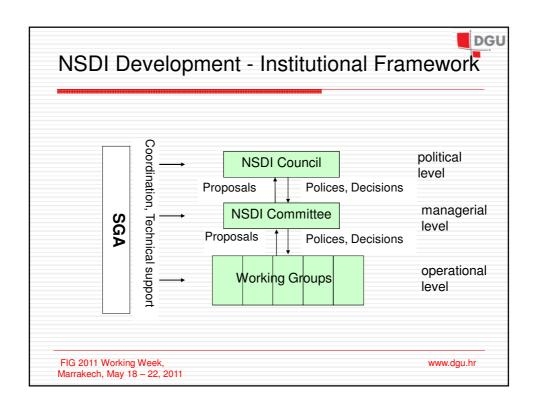
NSDI Development in Croatia: Legal Aspects

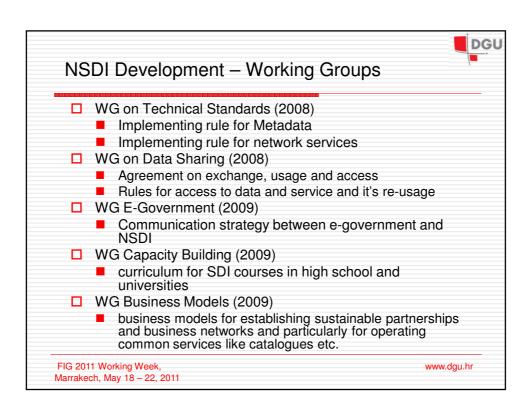



- □ Law on State Survey and Real Estate
 Cadastre (2007) first regulation on NSDI in Croatia
 - all in line with INSPIRE, only partly transposed
- INSPIRE contact point
- □ (2009) National Program for EU Accession obligation to transpose it till joining EU
 - draft NSDI Law in 2011 full transposition of INSPIRE

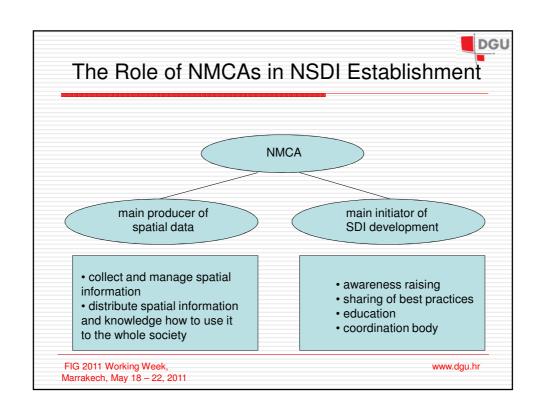
FIG 2011 Working Week, Marrakech, May 18 – 22, 2011 www.dgu.hr

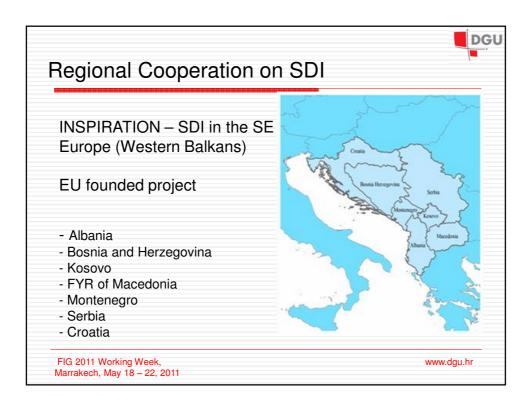












DGU Frame for regional cooperation All countries have in common: reform activities in land administration pushed by transition of economic system and grow of realestate market implementation of well proven international concepts and solutions usage of additional funding sources beside the state budget (donations, WB, EU) Differences: legislative framework organizational setup FIG 2011 Working Week www.dgu.hr Marrakech, May 18 - 22, 2011

Frame for regional cooperation



- ☐ All NMCA's have in common:
 - high expectation from the government and citizens
 - lack of staff and capacities
 - insufficient knowledge in some areas
 - organizational problems
- □ Differences:
 - Responsibilities and status inside administration
 - Relations with private sector

FIG 2011 Working Week, Marrakech, May 18 – 22, 2011 www.dgu.hr

Spatial Data Infrastructure in Western Balkan region



- Status:
 - Recognized in region as important conceptual and operational question
 - Follows general trend of SDI and INSPIRE development
 - basic NSDI legislation adopted in Croatia, Macedonia, Serbia – NMCA's in charge of implementation
 - pending legislation (BiH), initiatives in other countries
- □ Challenges:
 - lack of awareness, capacities, knowledge, data exchange culture

FIG 2011 Working Week, Marrakech, May 18 – 22, 2011 www.dgu.hr

INSPIRATION



Project purpose

 Promote SDI as a concept in order to prepare countries in the region for implementation of the INSPIRE direction

■ Expected results:

- Legislation regarding SDI framework prepared for implementation in each country
- Improved capacity of NMCA's officials and NSDI users in the field of SDI
- Raised awareness among public and government in NSDI / INSPIRE

FIG 2011 Working Week, Marrakech, May 18 – 22, 2011 www.dgu.hr

Regional collaboration - conclusion



- Countries and NMCA's in region are making a big steps forward regarding all aspects of spatial information
- □ SDI / INSPIRE recognized as a concept for future
- ☐ Regional approach recognized as a way for speeding up the implementation
- □ INSPIRATION and other projects tool for implementation

FIG 2011 Working Week, Marrakech, May 18 – 22, 2011 www.dgu.hr

